



VIEW OF PROPOSED POOL LOCATION – FUNCTIONALLY A REAR YARD, EFFECTIVELY SEPARATED FROM STREET BY SUNKEN TOPOGRAPHY (TAKEN BY JOHN MCDONOUGH ASSOCIATES)



AERIAL DRONE VIEW OF SUBJECT SITE (TAKEN BY JOHN MCDONOUGH ASSOCIATES)



AERIAL DRONE VIEW OF SUBJECT SITE (TAKEN BY JOHN MCDONOUGH ASSOCIATES)




AERIAL DRONE VIEW OF SUBJECT SITE (TAKEN BY JOHN MCDONOUGH ASSOCIATES)



AERIAL DRONE VIEW OF SUBJECT SITE (TAKEN BY JOHN MCDONOUGH ASSOCIATES)




AERIAL DRONE VIEW OF SUBJECT SITE (TAKEN BY JOHN MCDONOUGH ASSOCIATES)




AERIAL DRONE VIEW OF SUBJECT SITE (TAKEN BY JOHN MCDONOUGH ASSOCIATES)



AERIAL DRONE VIEW OF SUBJECT SITE (TAKEN BY JOHN MCDONOUGH ASSOCIATES)



AERIAL DRONE VIEW OF SUBJECT SITE (TAKEN BY JOHN MCDONOUGH ASSOCIATES)



AERIAL DRONE VIEW OF SUBJECT SITE (TAKEN BY JOHN MCDONOUGH ASSOCIATES)